Planning Committee



MAJOR APPLICATIONS

23/04191/REM Netherhall Farm, Worts' Causeway



23/04191/REM Site Layout/Ground Floor Plan



23/04191/REM Street Elevations







Section B - part 2



Section A - part 1





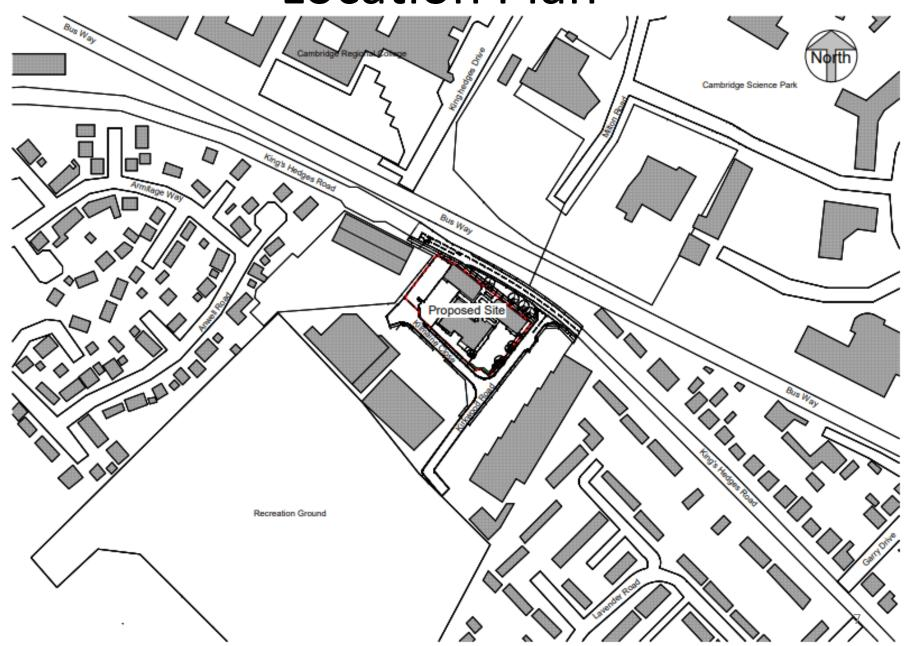


23/04289/FUL

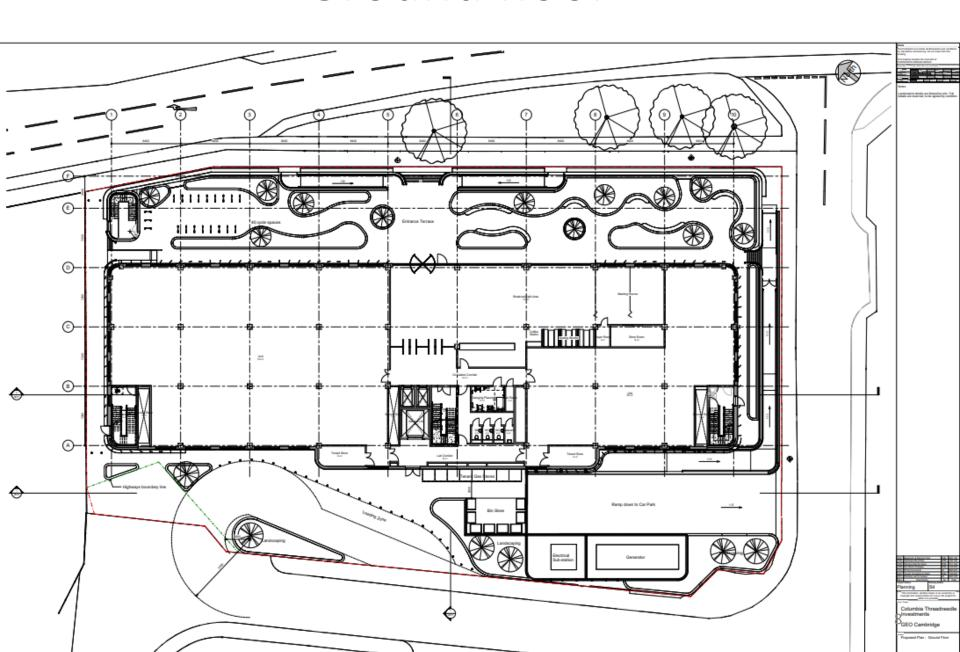
Demolition of existing buildings and structures, and erection of building (Class E(g)i/ii) with associated access, site infrastructure, landscaping and car and cycle parking provision.

Brookmount Court Kirkwood Road Cambridge Cambridgeshire CB4 2QH

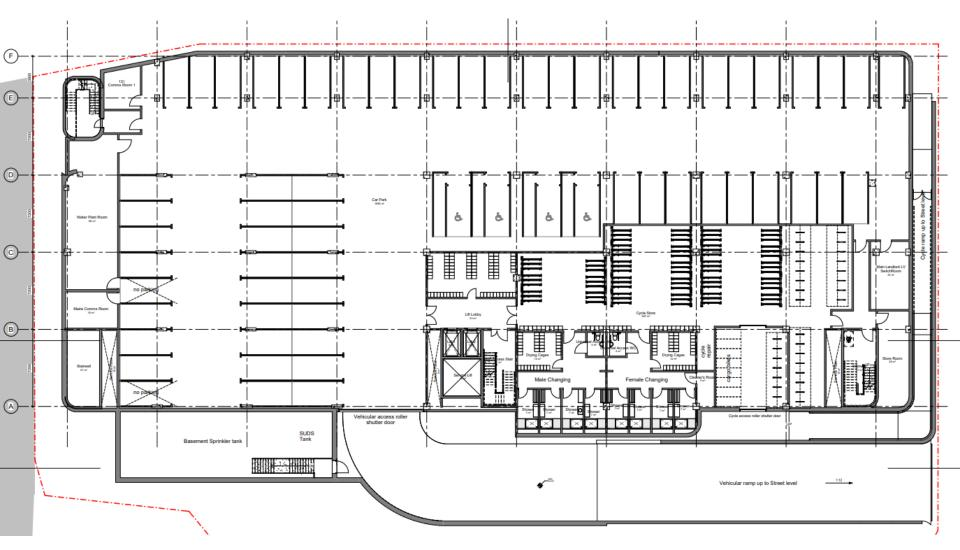
Location Plan



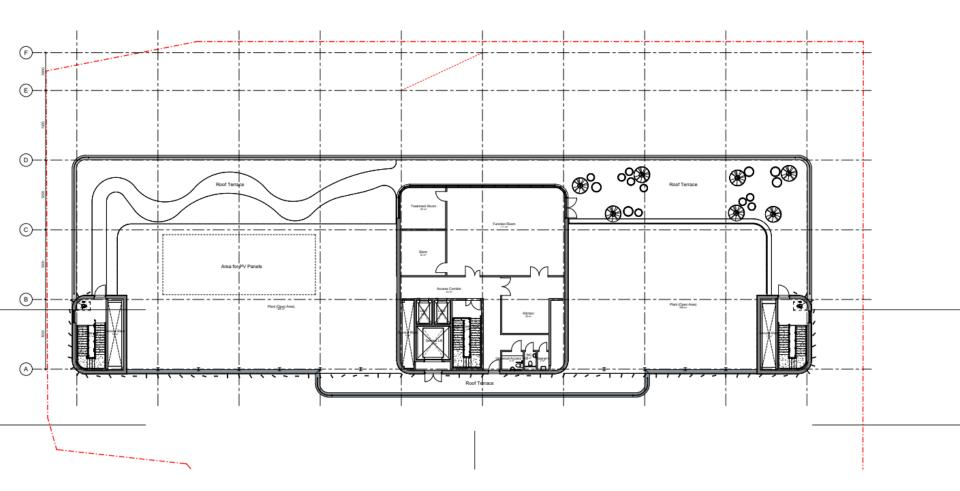
Ground floor



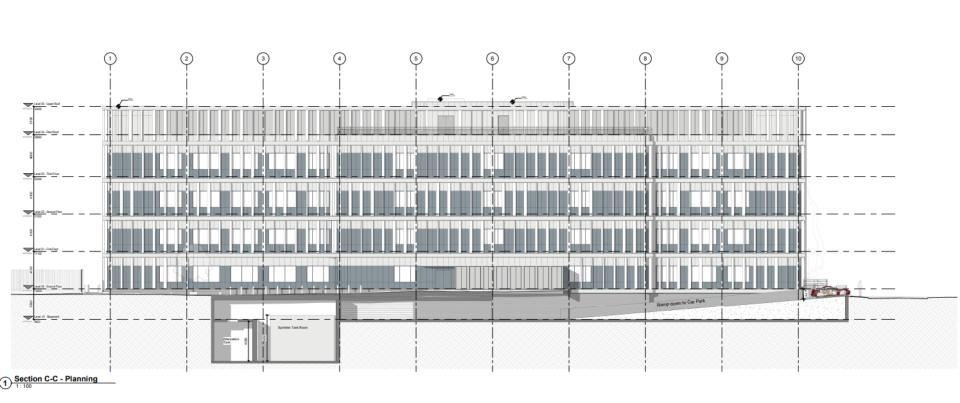
Basement



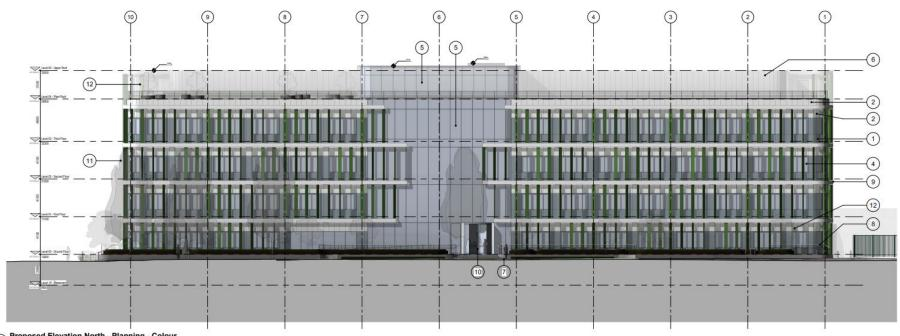
Roof terrace



Section

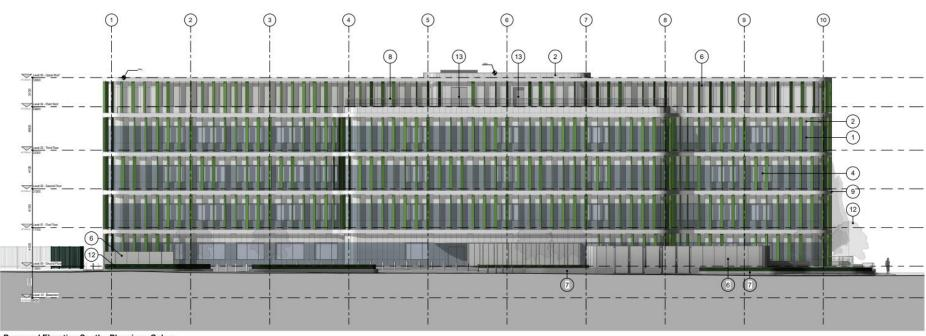


Elevation north



1) Proposed Elevation North - Planning - Colour

Elevation south



1) Proposed Elevation South - Planning - Colour

Façade visualisation



Façade visualisation



Landscaping

NTRANCE TERRACE STUDY





Frontage cycle parking

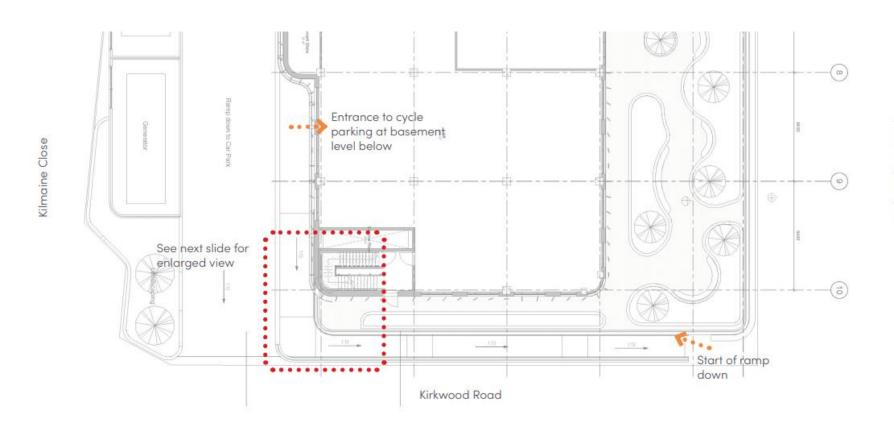




King's Hedges Road

Cycling parking

- · The access route has been designed following the guidance in Cambridge City Council's cycle parking SPD.
- · The width of the upper section of the ramp is 1.8m wide and it has a gradient of 1:13, which meets local policy standards.
- Cyclists will make the turn where the space is widest (2600mm on the lower section).



Terrace

